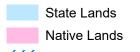
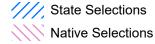


## North Slope Area Plan Map 3-1.2 Arctic Tidelands Region Central Planning Units and Designations Arctic Tidelands Planning Units
















Land use designations only apply to land owned by the State Department of Natural Resources, as indicated by the management units on this map. There are some small private parcels contained within these units but the designation does not apply to these non-state lands.

This map is for graphic representation only and is intended to be used only as a guide. Areas outside of the planning area are shaded out. Colors may appear darker.

Created: May, 2021 IJE, JLG, DNR, DMLW, RADS
Projected Coordinate System: NAD 1983 UTM Zone 6 North

