
MANAGEMENT PLAN FOR THE EAGLE RIVER GREENBELT IN CHUGACH STATE PARK

 $\boldsymbol{1992}$





Prepared by the Division of Parks & Outdoor Recreation Department of Natural Resources State of Alaska



MANAGEMENT PLAN FOR THE EAGLE RIVER GREENBELT IN CHUGACH STATE PARK

1992

Prepared by the Division of Parks & Outdoor Recreation Department of Natural Resources State of Alaska

ITE OF ALASKA

DEPARTMENT OF NATURAL RESOURCES

DIVISION OF PARKS AND OUTDOOR RECREATION

WALTER J. HICKEL, GOVERNOR

3601 C STREET, SUITE 1200 ANCHORAGE, ALASKA 99503 PHONE: (907) 762-2600

MAILING ADDRESS: P.O. BOX 107001 ANCHORAGE, ALASKA 99510-7001

August 11, 1992

Dear Alaskan:

This management plan for the lower Eagle River Valley in Chugach State Park establishes direction for the conservation and use of 4,000 acres of prized public land in the state's largest city and the nation's 3rd largest state park.

Initially part of Chugach State Park, the Eagle River greenbelt became private land under provisions of the Alaska Native Claims Settlement Act. Then, in an extraordinary community wide effort of cooperation to restore these lands to public ownership, the Municipality of Anchorage, the State of Alaska and Eklutna, Inc., once again established the Eagle River greenbelt as part of Chugach State Park.

Credit goes to the citizens of Anchorage who supported the restoration of these lands to perpetual public use and enjoyment.

On behalf of all citizens I adopt this management plan as state policy.

Neil d. Johannsen Director

TABLE OF CONTENTS

			PAGE
I.	INTRODUCTION		1
	A.	Eagle River Greenbelt Overview (size, location, setting, existing recreational uses)	
	B.	Existing Plans & Amendments	
		 Chugach State Park Master Plan Anchorage Municipal Eagle 	2
		River Greenbelt Plan	3
		3. Chugach State Park Master Plan Amendments	5
	C.	Eagle River Greenbelt Planning Process	
		 Planning Team Public Meetings Public Comment Period 	7 7 8
II.	ARI	EA INVENTORY	9
	A.	Geomorphology	9
		1. Slope 2. Soils	9 10
	B.	Visual Character	10
	C.	Vegetation	11
	D.	Wildlife Habitat	12

			PAGE
]	E.	Wetlands and Floodplain	12
		1. Wetlands	12
		2. Floodplain	19
	F.	Water Quality	20
	G.	Land Status	21
		1. Land Use	21
		2. Zoning	22
		3. Land Ownership	27
		4. Land Acquisitions	28
III.	ISSUES AND RECOMMENDATIONS		
	(In a	lphabetical order)	30
		ss/Parking	30
	All-Terrain Vehicles		30
	Acquisition of Land		33
	Area Name Change		33
	Campgrounds		33
	Carrying Capacity		33
	Chugach State Park Master Plan		34 34
		mercial Operations	34
	Conflicts (Possible Recreational Use)		35
	Dog Mushing		36
	Eagle River Rec. Waters Classifications Encumbrances: Documented and Undocumented		40
		estrian Trails	40
		ing and Hunting Impacts/Regulations	40
	Flight-Seeing		41
	Golf Course Development		41
		nd Bridge Crossing	41
	Inte	42	
	Lan	42	
		rations Budget	43
	-	k Regulations	44
		ate Inholdings/Land Status	44

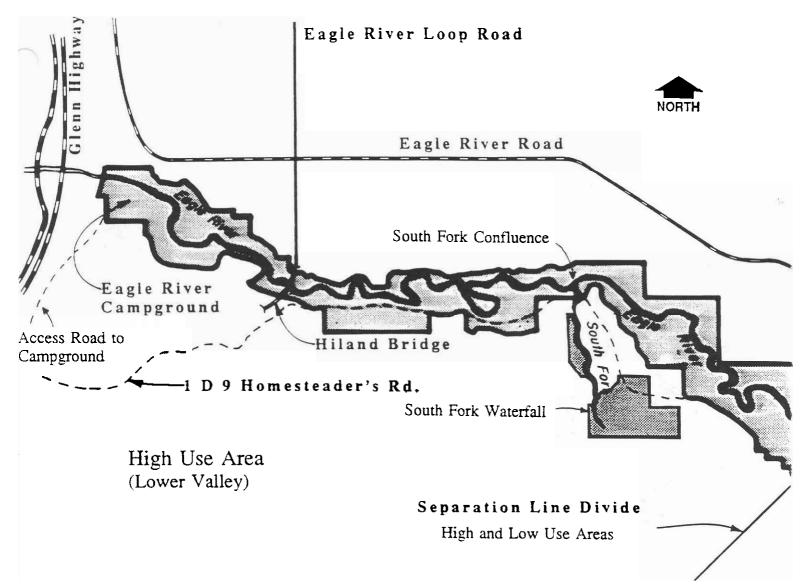
			PAGE	
		ic Use Cabins	44	
		Refuse Disposal and Clean-up Resort/Ski Area Development		
		urce Protection	46	
	Sign	•	46	
		v Vehicles	47	
		t Fish	47 48	
		Storm Drains Trails/Trail Design/Trail Development Trail Access/Easements		
	Tres	57 57 57 58		
	Utili			
	Visit			
	Wet	Wetlands Wildlife		
	Wild			
IV.	ACC	CESS/PARKING OPTIONS	60	
v.	MANAGEMENT DIRECTION/IMPLEMENTATION		61	
	A.	Phasing	61	
	В.	Plan Review/Modification/Amendment	61	
	PENDI	CES	62	
APT	END		62	
	Α.	Chugach State Park Master Plan: Eagle River Planning Unit		
		Development and Phasing Plan	62	
		Bevelopment and Thasing Than	02	
	В.	Encumbrances: Documented and Undocumented	63	
	C.	Land Acquisitions (non-critical)	6 6	
	D.	Eagle River Greenbelt Planning Team	69	
	E.	Acknowledgment	69	
	F.	Plat of Eagle River Greenbelt	70-75	
	± ,	- The of Hughe Mitter arounder	10-10	

PAGE

REFERENCE MAPS

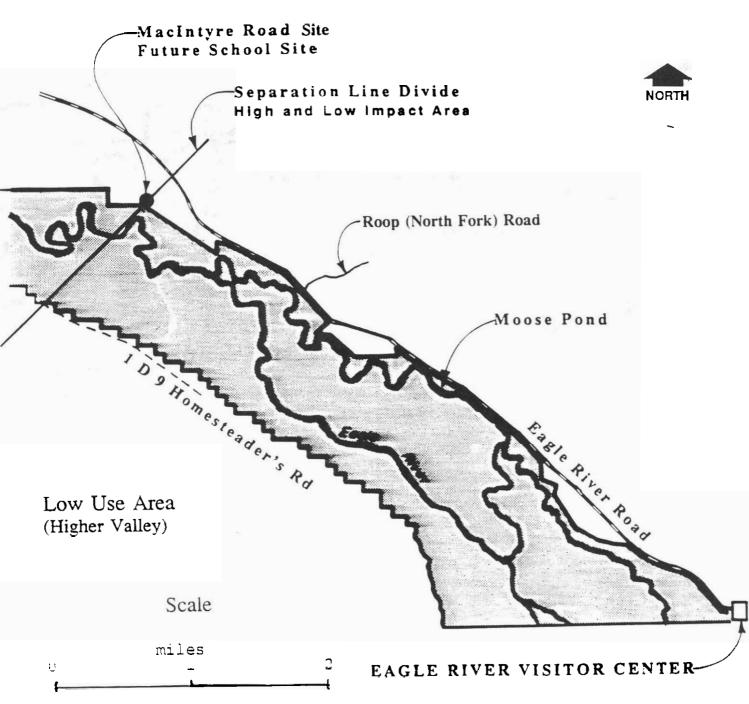
1.	Eagle River Greenbelt Map	Figure 1-2	vi-vii
2.	Wetlands and Floodplain Map	Figures 3-6	14-17
3.	Land Status Map	Figures 7-10	23-26
4.	Access Sites Map	Figure 11-12	31-32
5.	Recreational Water Classification	Figure 13-14	38-39
6.	Snow Vehicle Use Map	Figure 15-16	49-50
7.	Trail Development	Figure 17-18	53-54
8.	Plat of Eagle River Greenbelt	Figures 19-24	70-75

Figure 1.



EAGLE RIVER GREENBELT MAP

Figure 2.



1 mile = 1 3/8 inches