

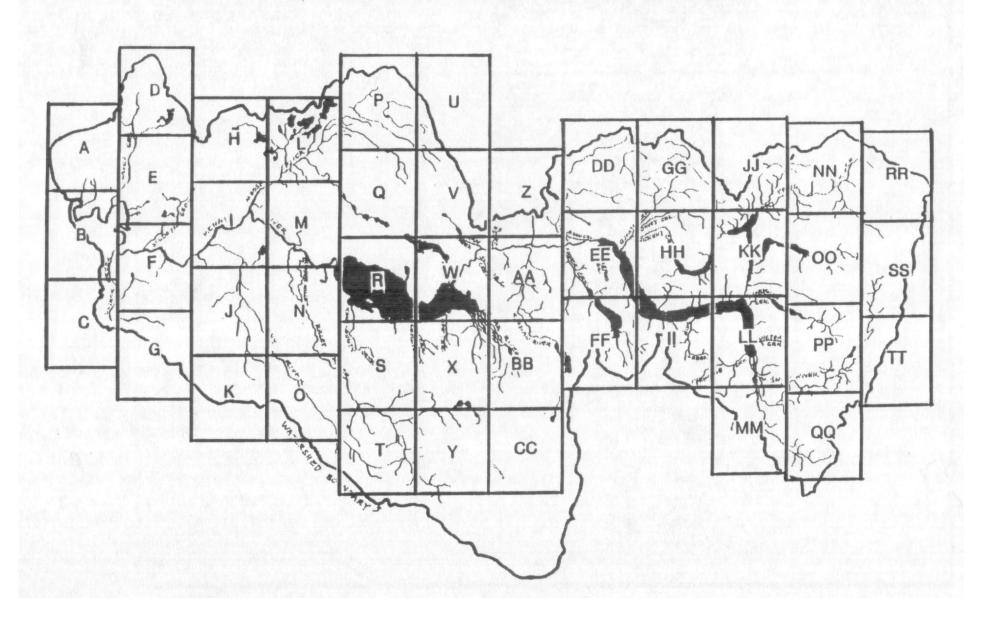
Appendices

A.	Plan Boundary	$\bullet = g_{s}^{(1)}$
B.	Plan Units (State)	•
C.	Permitting Procedures	. C-1
D.	Permitting of Instream Structures	. D-1
E.	Memorandum of Understanding	. E-1
F.	Leasehold Location Order #20	. F-1
G.	Special land Use Designation	. G-1
H.	Kenai River Special Management Area	
٠	Statute 41.21.502	. H-1

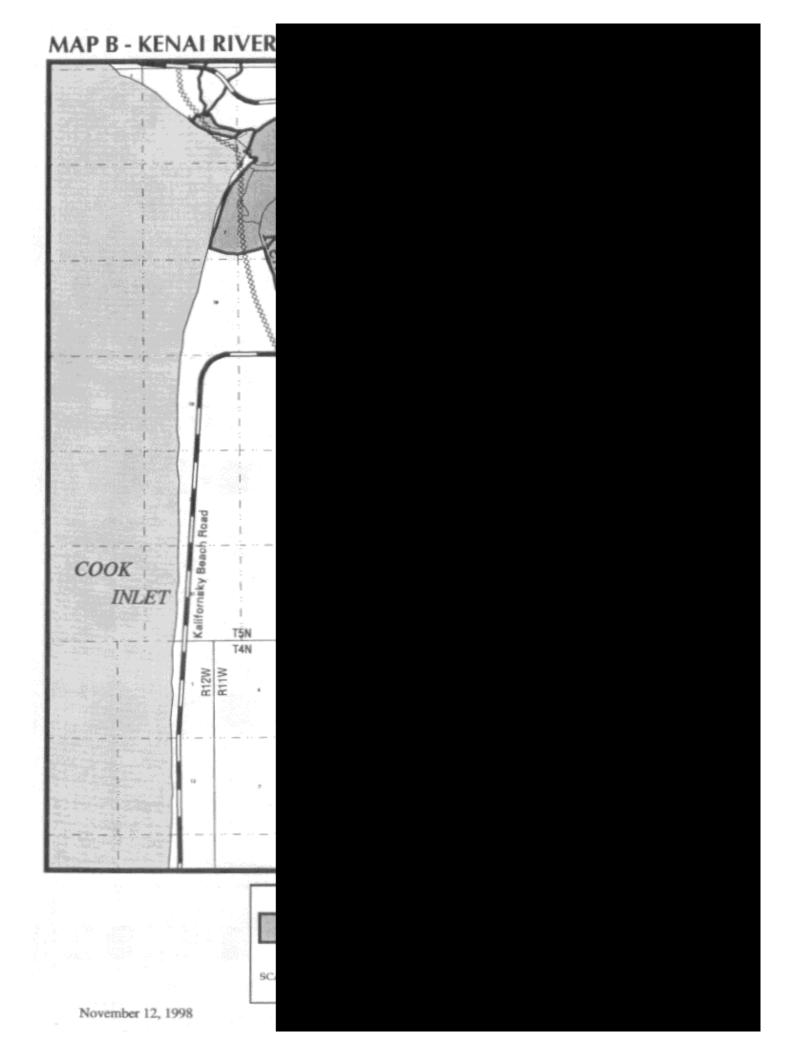
Kenai River Comprehensive Management Plan December 1997

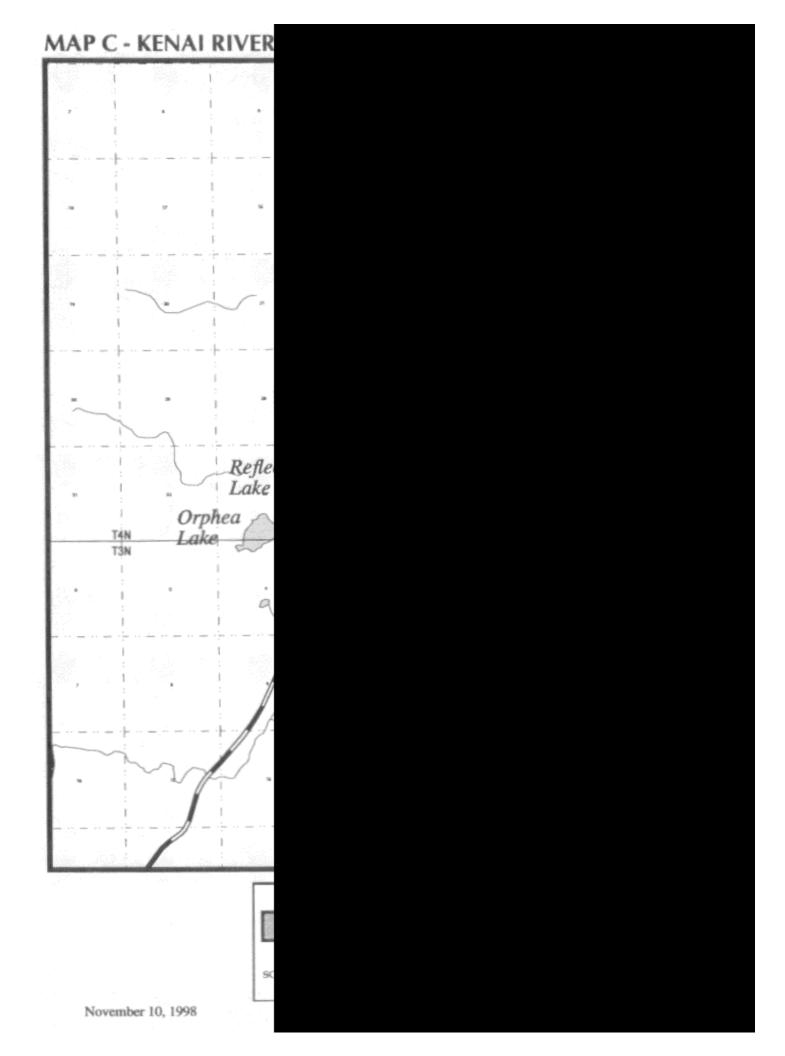
Appendix A Plan Boundary

KRSMA Plan Boundary Index Map



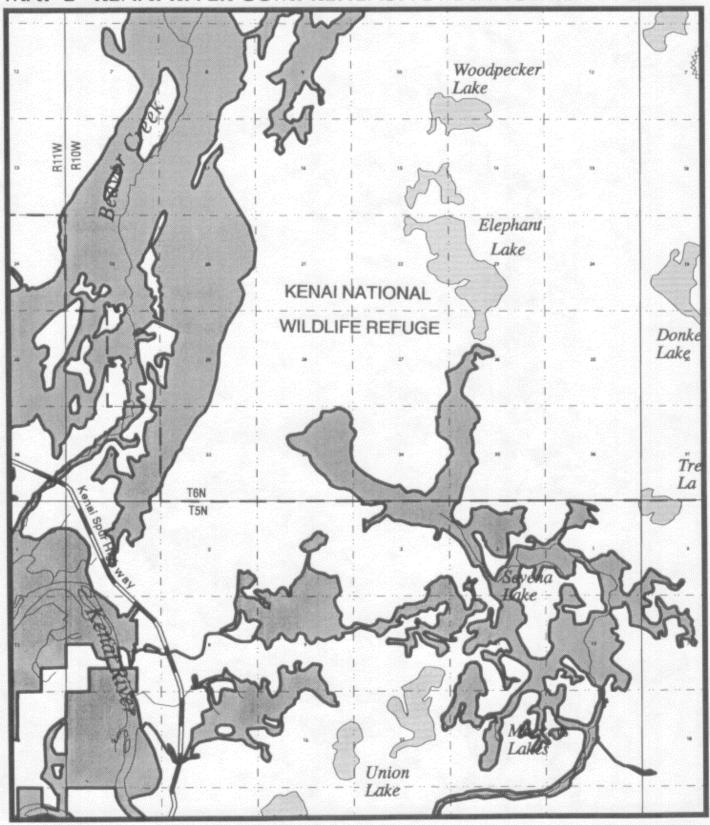
MAP A - KENAI RIVER Salamatof Lake/Lake Arnes Lower Salamatof Lake COOK INLET November 10, 1998






MAP D - KENAI RIVER T7N Ermine Lake November 10, 1998

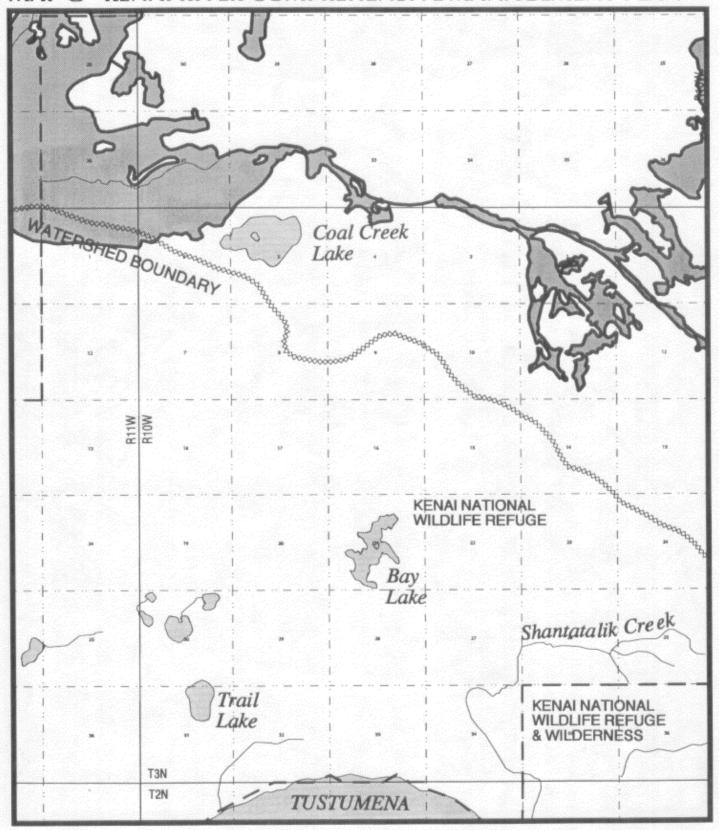
MAP E - KENAI RIVER COMPREHENSIVE MANAGEMENT PLAN

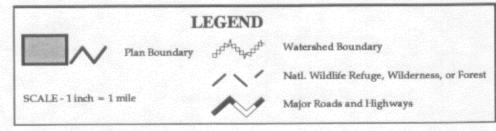




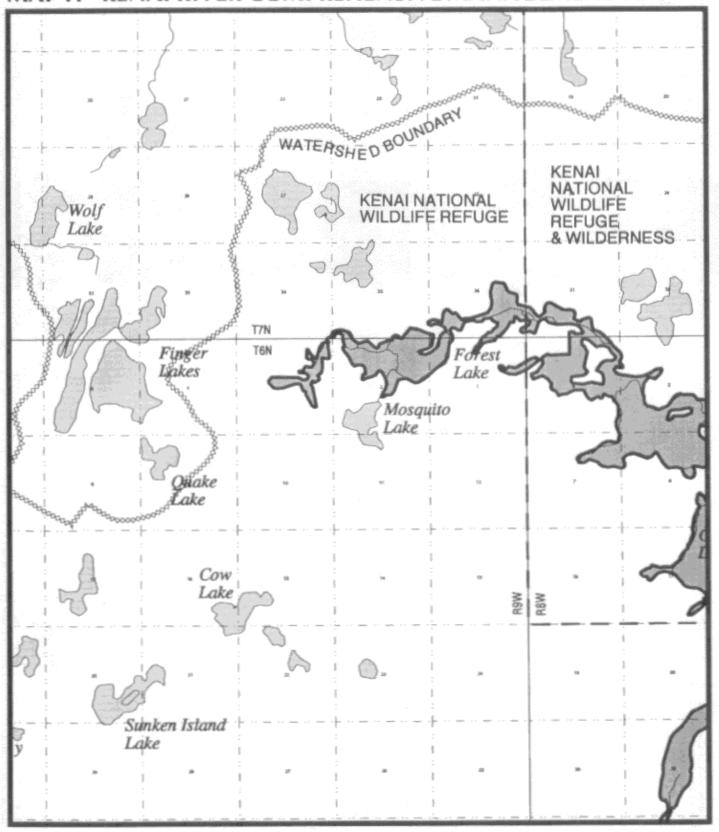
MAP F - KENAI RIVER SOLDOTNA November 10, 1998

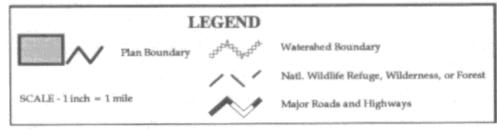
MAP G - KENAI RIVER COMPREHENSIVE MANAGEMENT PLAN







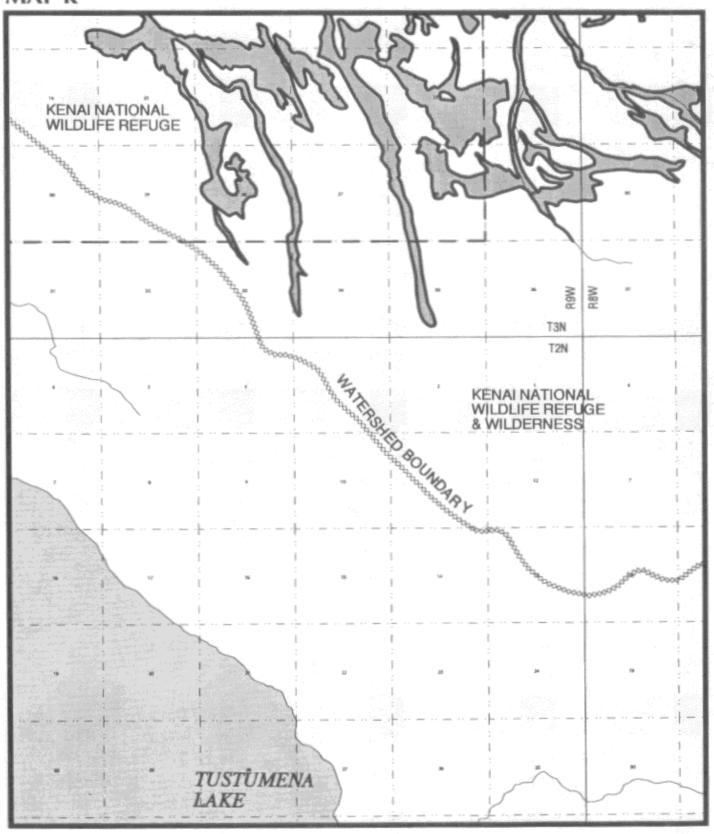
MAP H - KENAI RIVER COMPREHENSIVE MANAGEMENT PLAN

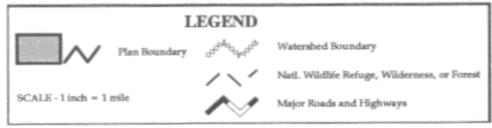






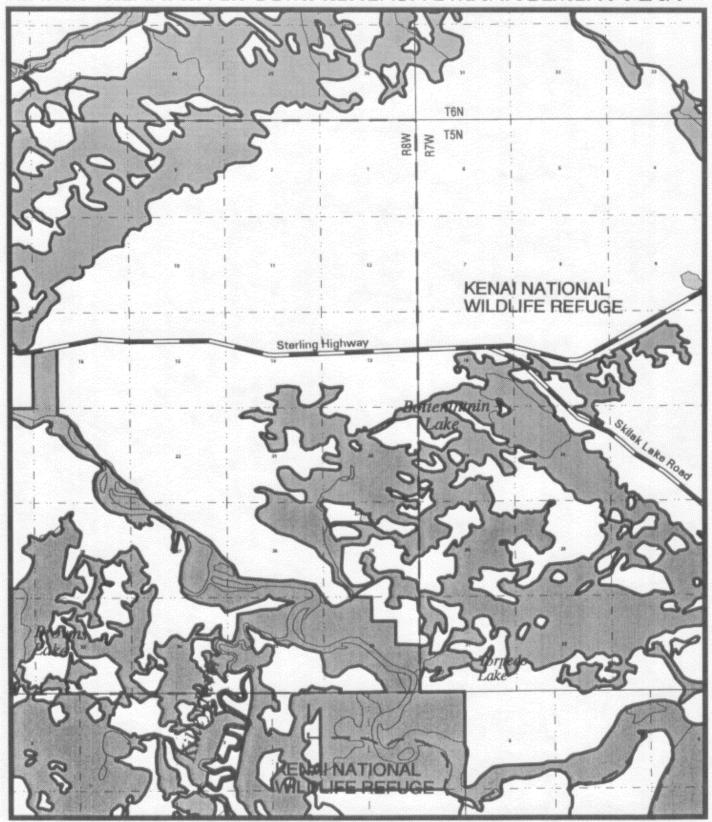







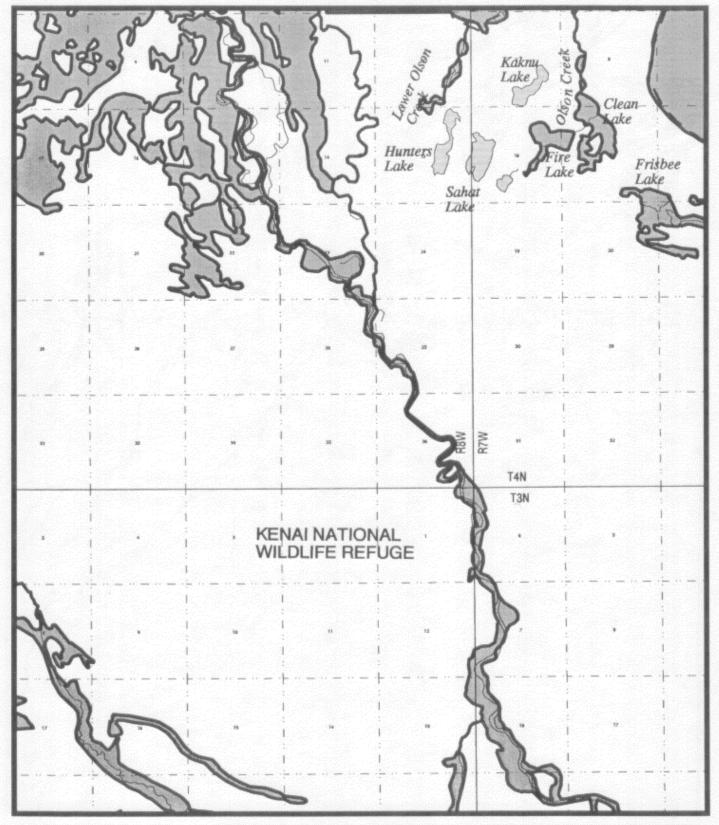



MAP M - KENAI RIVER COMPREHENSIVE MANAGEMENT PLAN



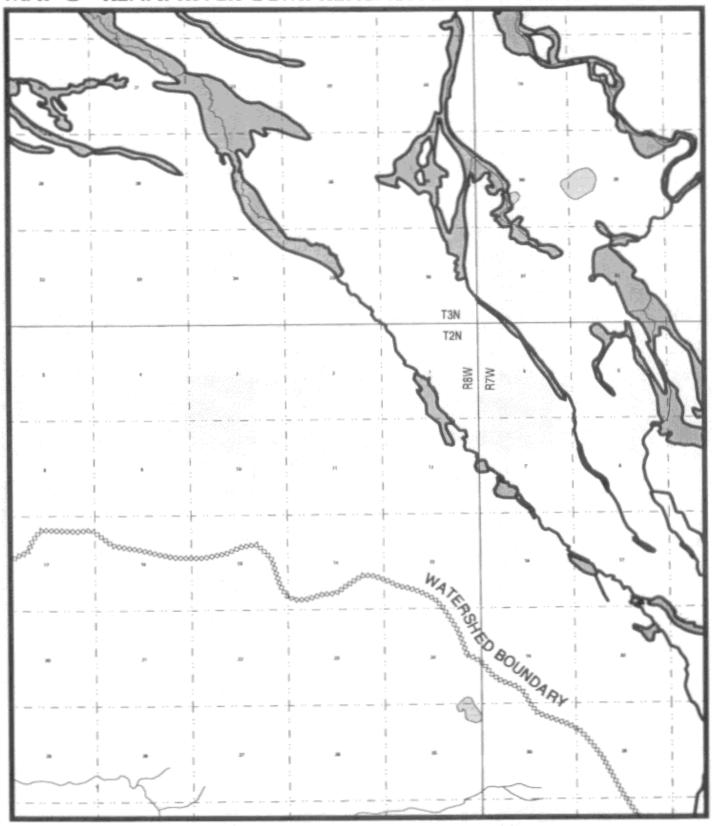



MAP N - KENAI RIVER COMPREHENSIVE MANAGEMENT PLAN







MAP O - KENAI RIVER COMPREHENSIVE MANAGEMENT PLAN



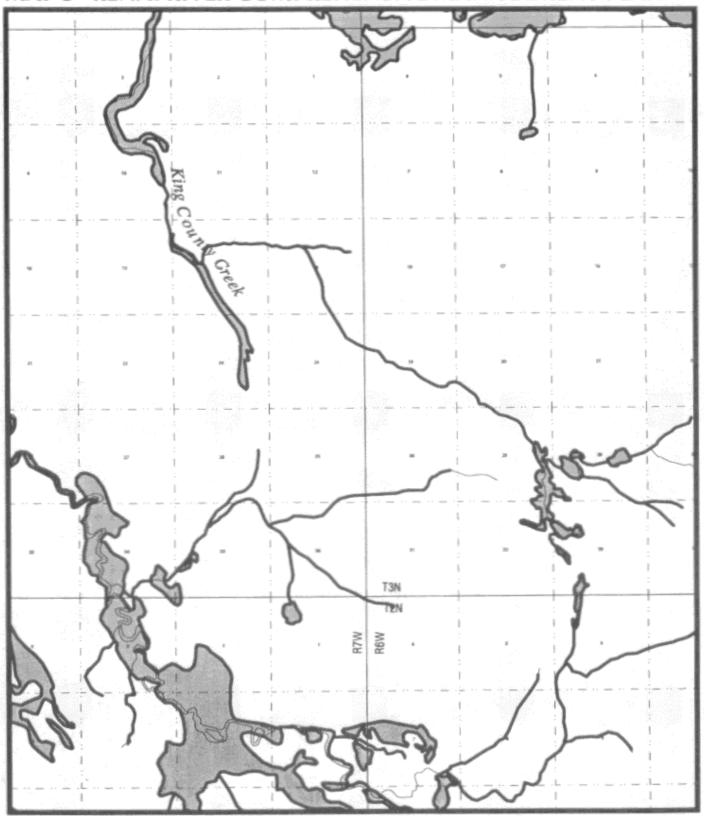


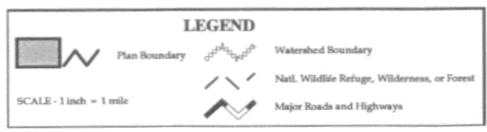
MAP P - KENAI RIVER HALL RSHED BOUNDARY November 10, 1998



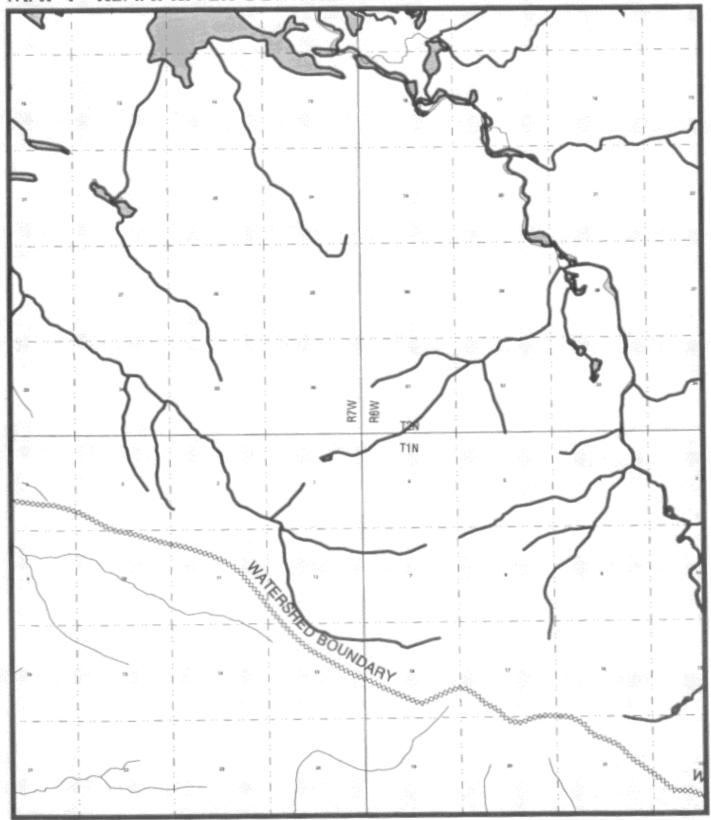



MAP S - KENAI RIVER COMPREHENSIVE MANAGEMENT PLAN



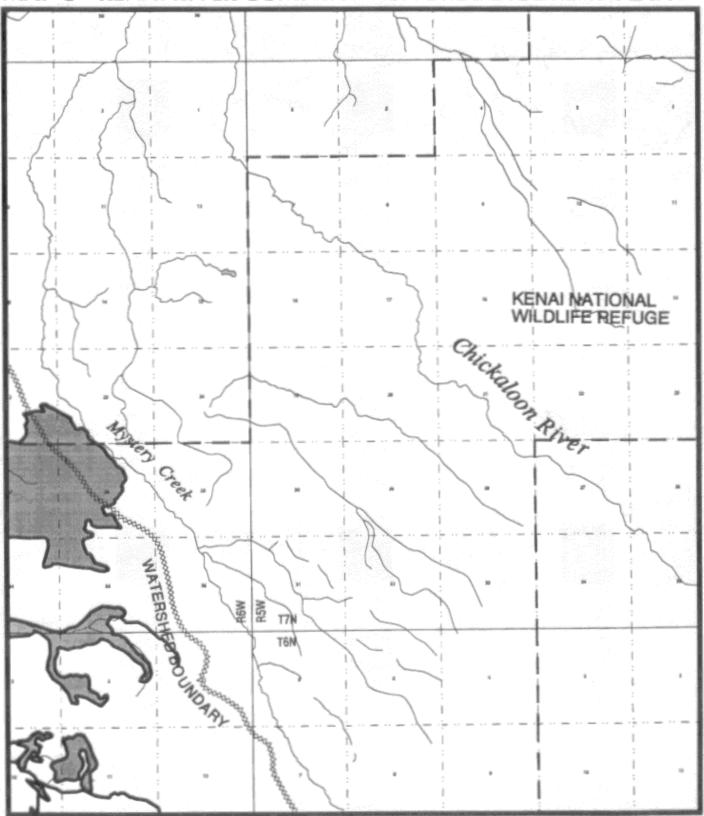



MAP T - KENAI RIVER COMPREHENSIVE MANAGEMENT PLAN



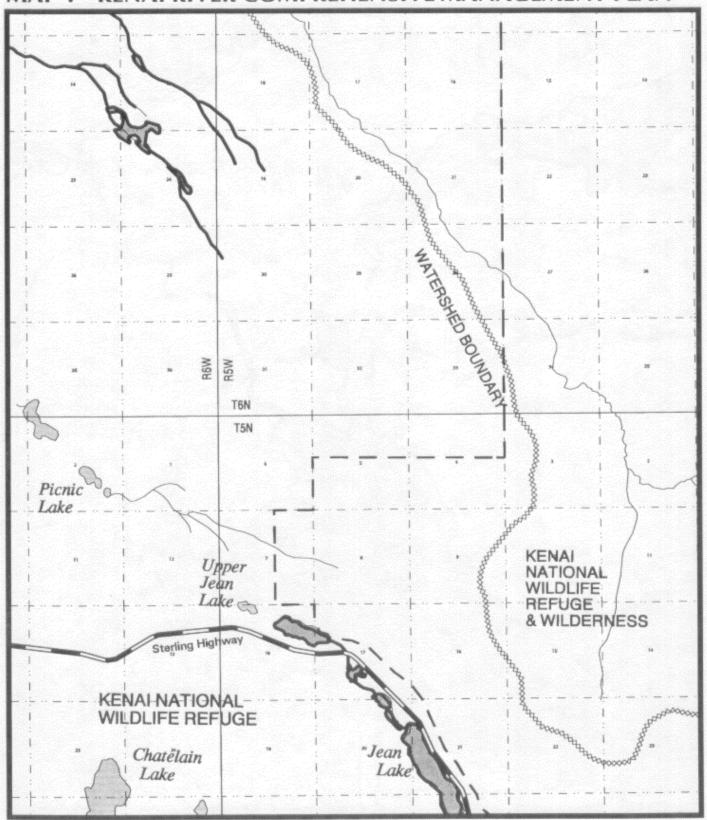


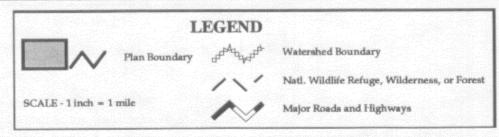
MAP U - KENAI RIVER COMPREHENSIVE MANAGEMENT PLAN



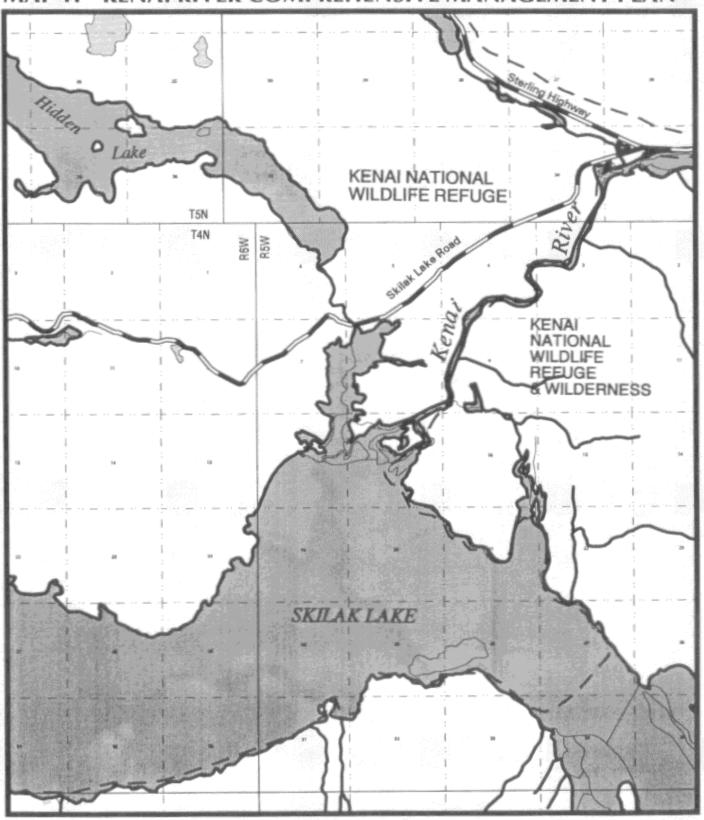


MAP V - KENAI RIVER COMPREHENSIVE MANAGEMENT PLAN



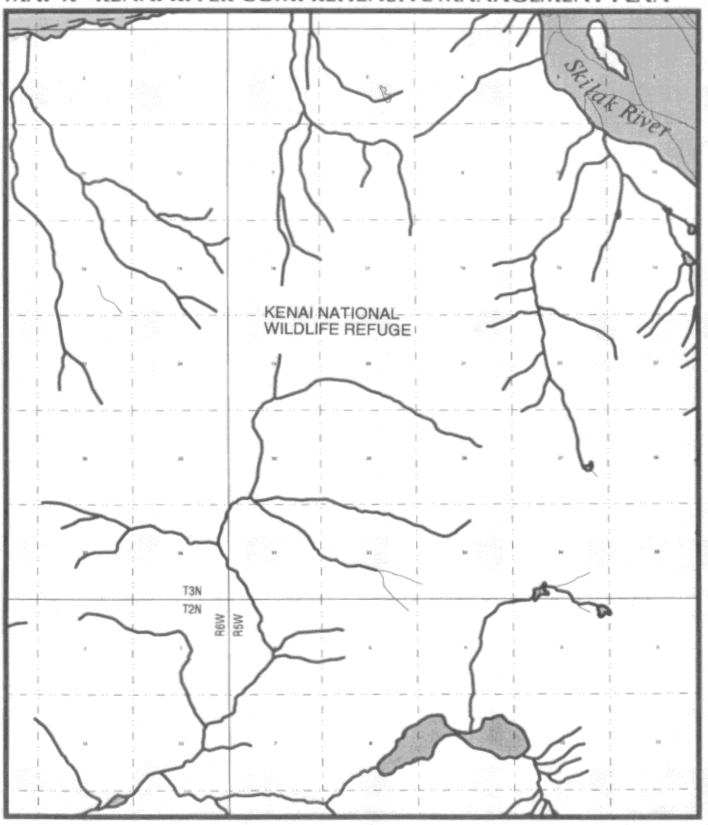


MAP W - KENAI RIVER COMPREHENSIVE MANAGEMENT PLAN



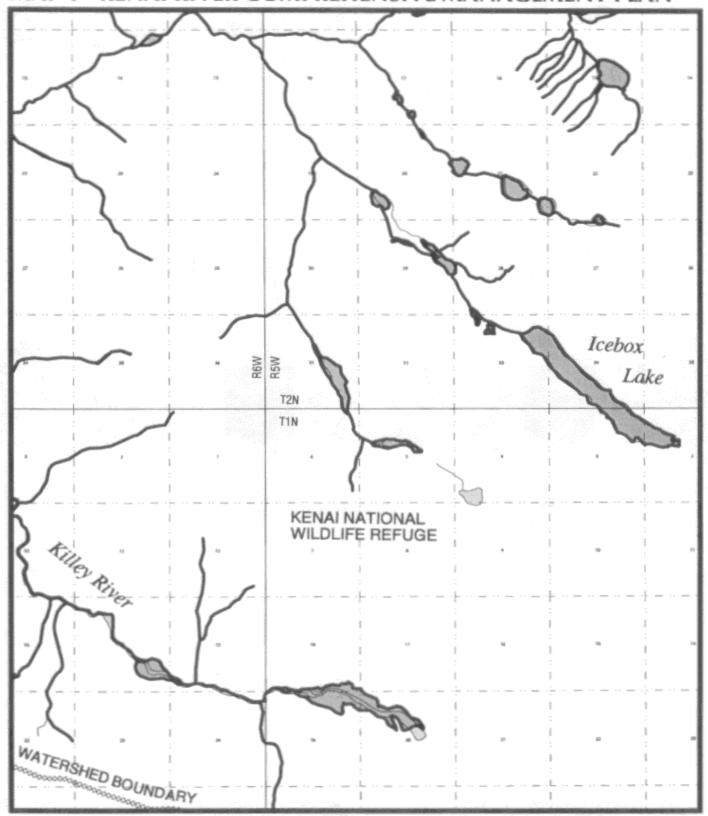


MAP X - KENAI RIVER COMPREHENSIVE MANAGEMENT PLAN



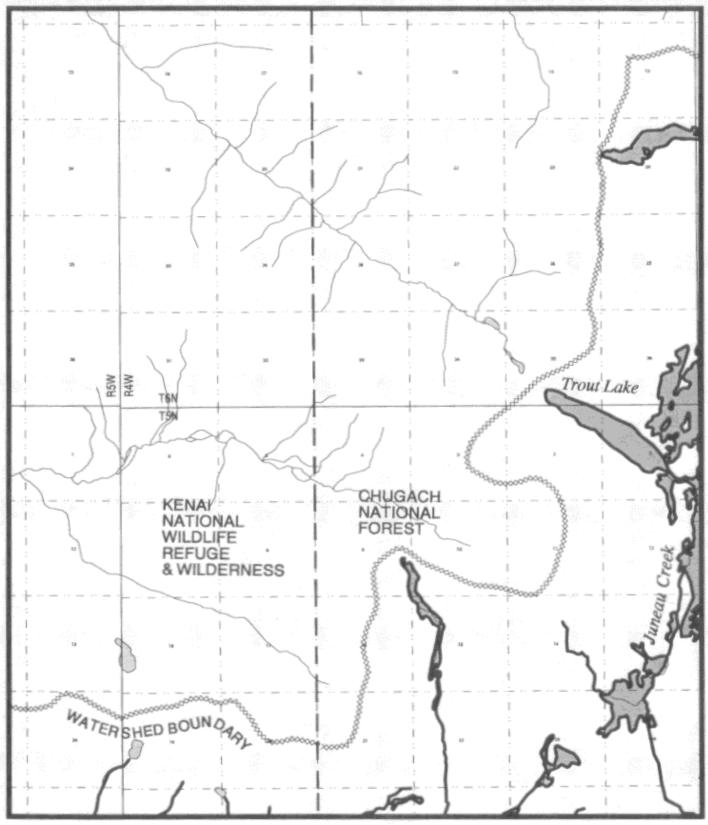



MAP Y - KENAI RIVER COMPREHENSIVE MANAGEMENT PLAN



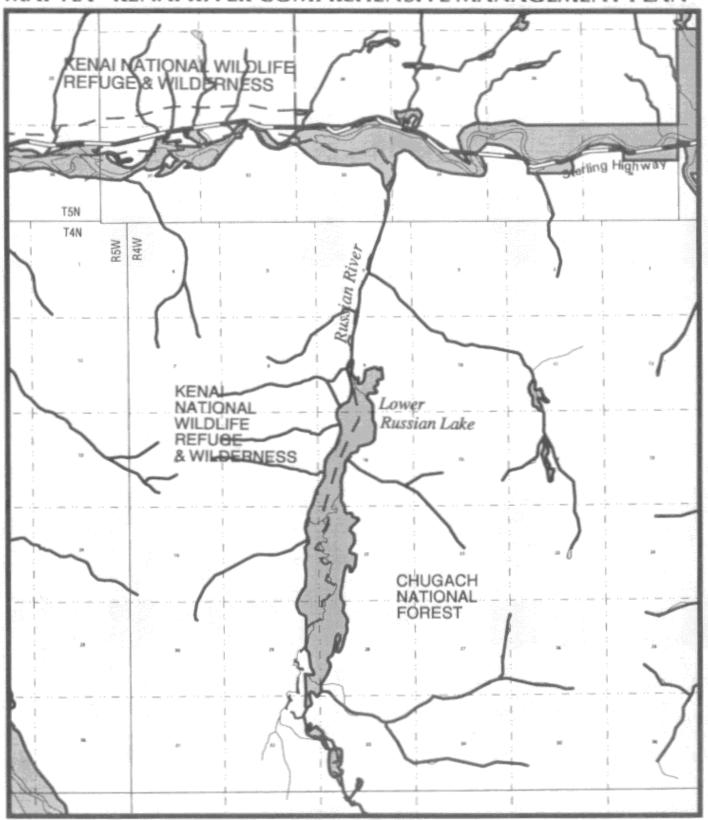


MAP Z - KENAI RIVER COMPREHENSIVE MANAGEMENT PLAN



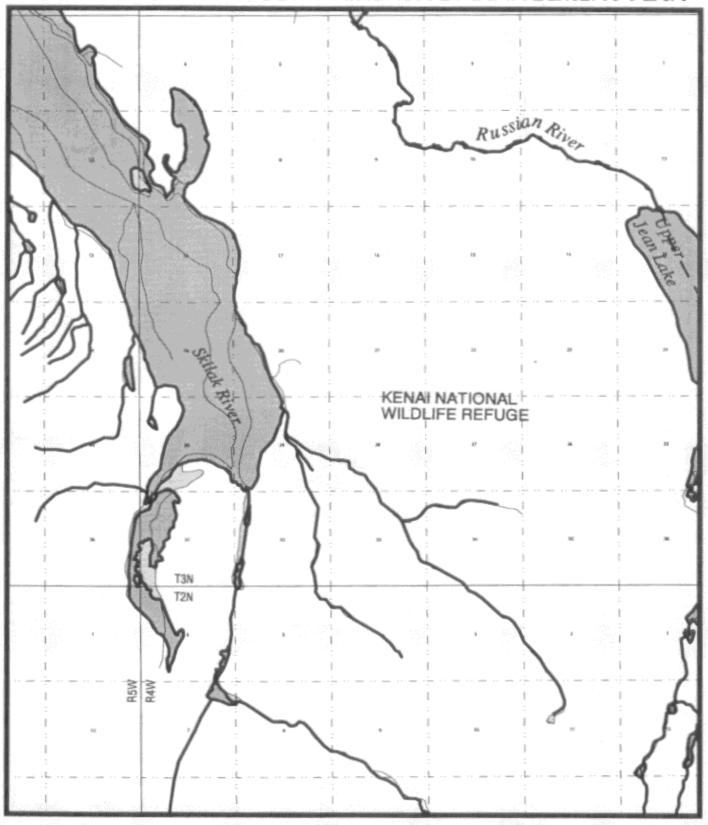


MAP AA - KENAI RIVER COMPREHENSIVE MANAGEMENT PLAN



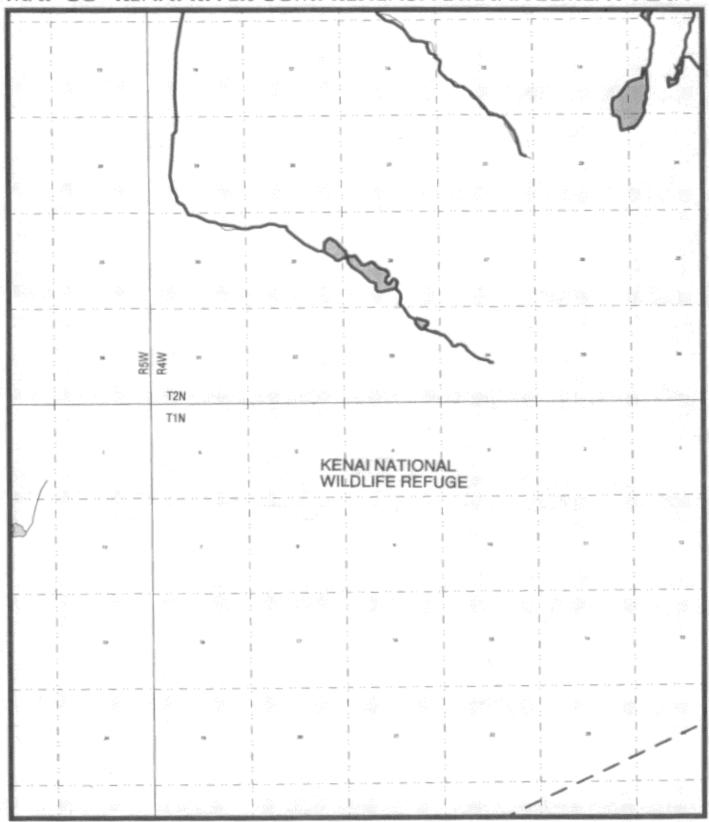



MAP BB - KENAI RIVER COMPREHENSIVE MANAGEMENT PLAN



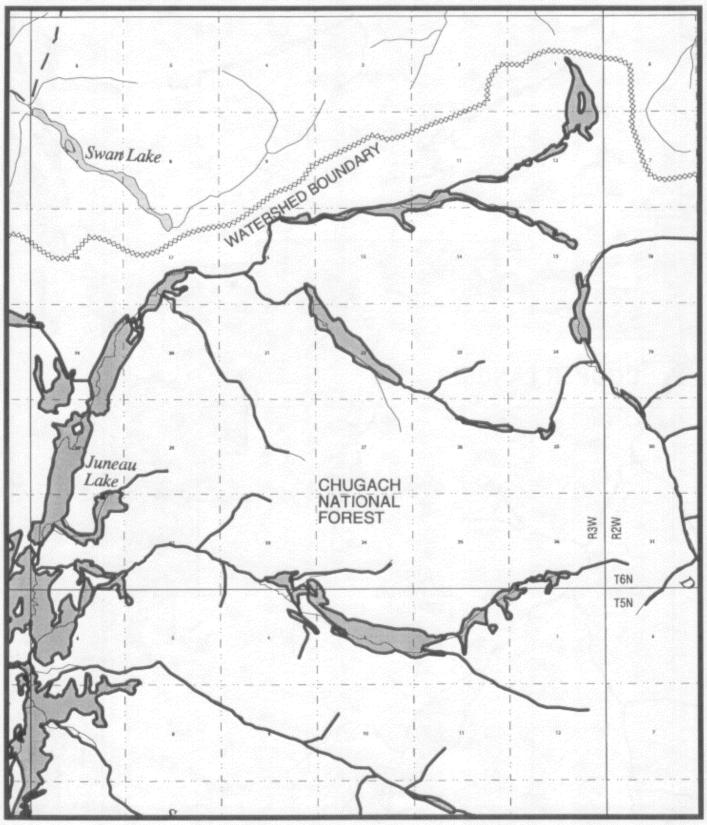


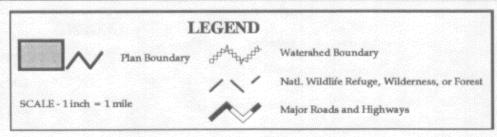
MAP CC - KENAI RIVER COMPREHENSIVE MANAGEMENT PLAN



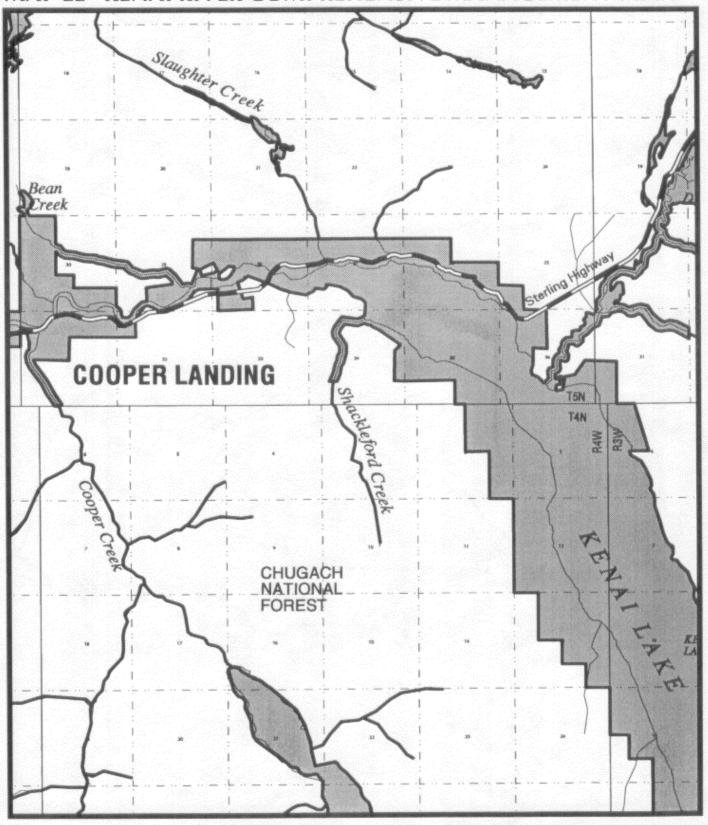



MAP DD - KENAI RIVER COMPREHENSIVE MANAGEMENT PLAN



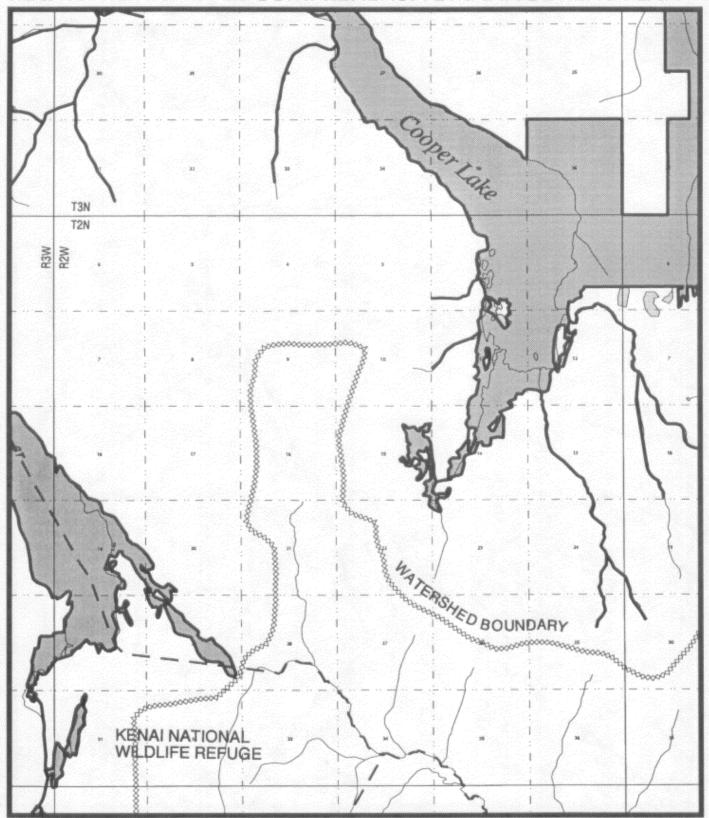



MAP EE - KENAI RIVER COMPREHENSIVE MANAGEMENT PLAN



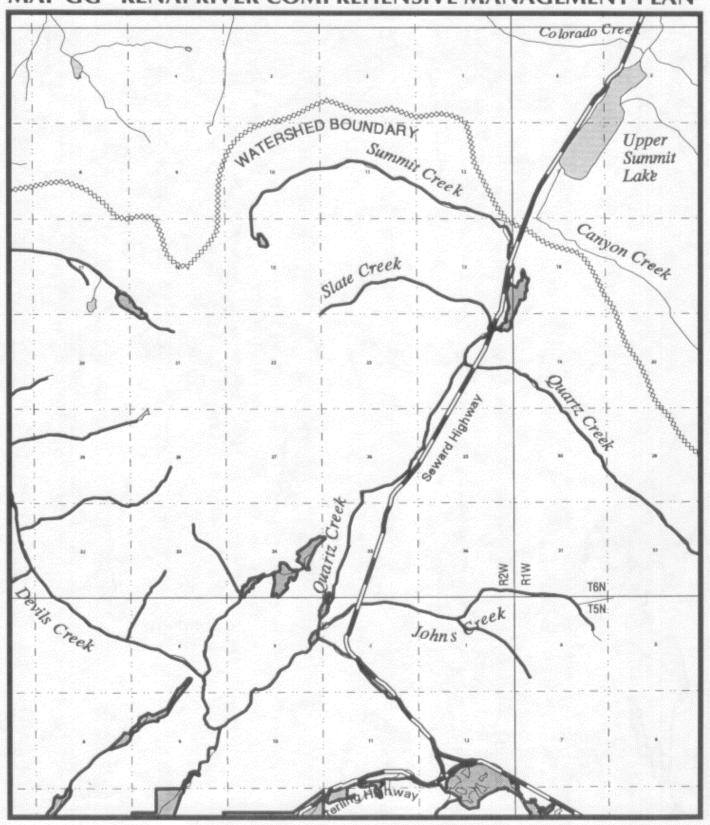



MAP FF - KENAI RIVER COMPREHENSIVE MANAGEMENT PLAN



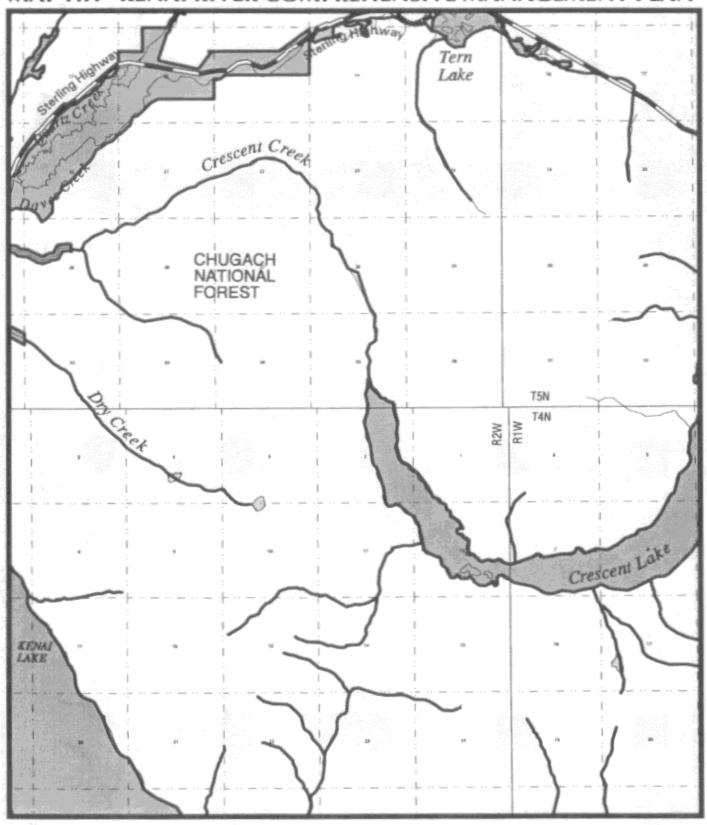


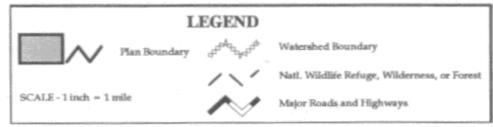
MAP GG - KENAI RIVER COMPREHENSIVE MANAGEMENT PLAN



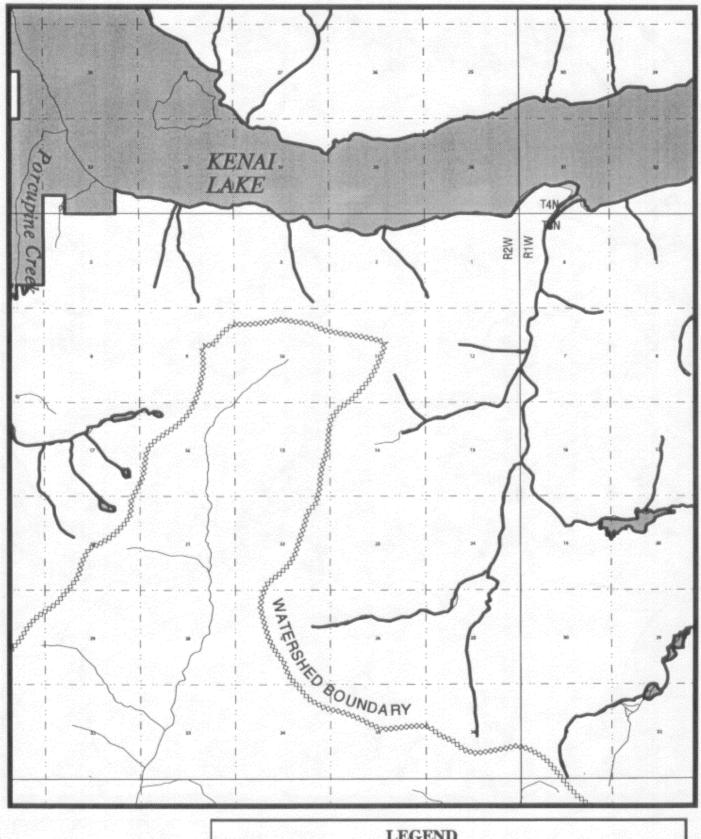



MAP HH - KENAI RIVER COMPREHENSIVE MANAGEMENT PLAN



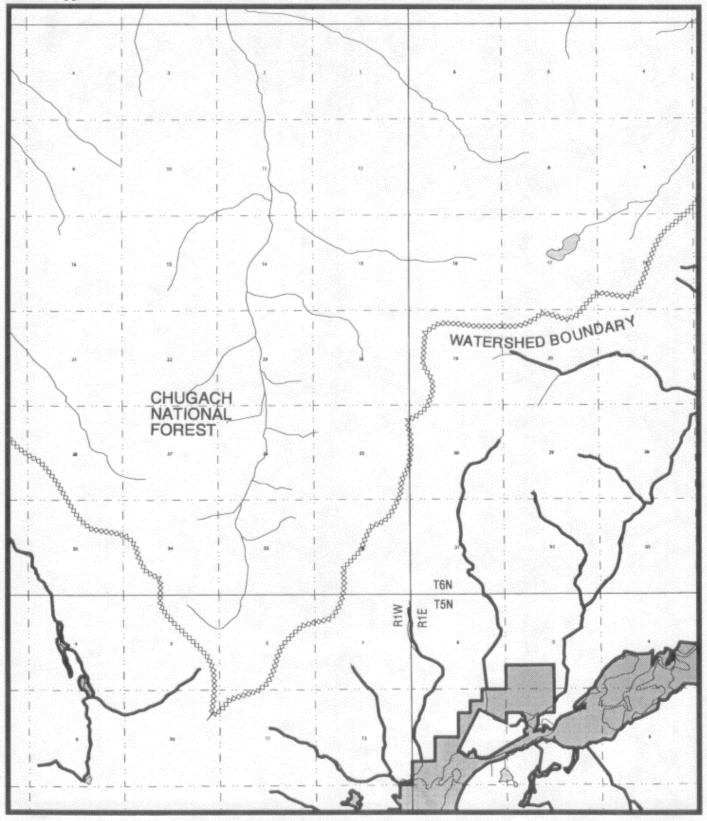



MAP II - KENAI RIVER COMPREHENSIVE MANAGEMENT PLAN



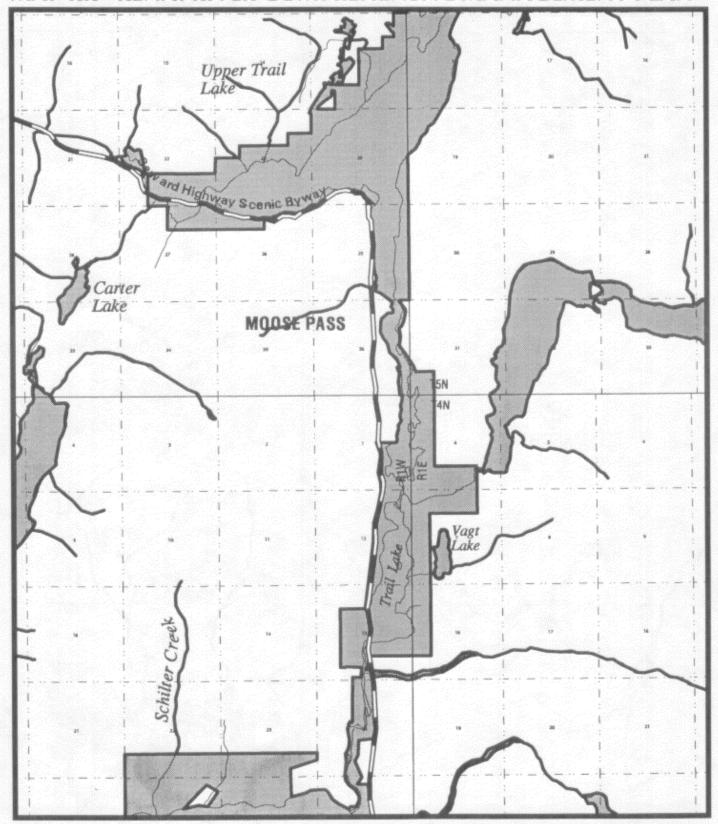


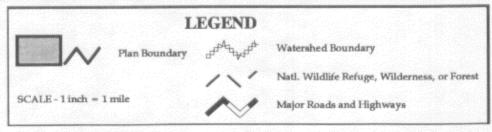
MAP JJ - KENAI RIVER COMPREHENSIVE MANAGEMENT PLAN

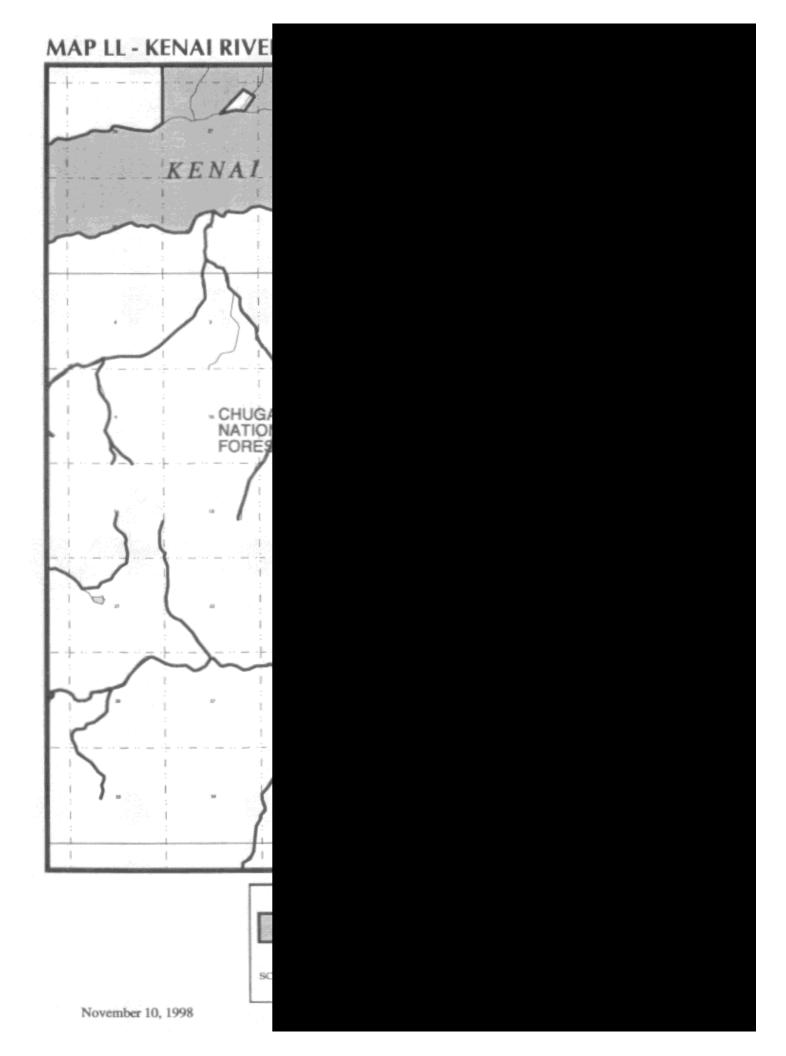




MAP KK - KENAI RIVER COMPREHENSIVE MANAGEMENT PLAN

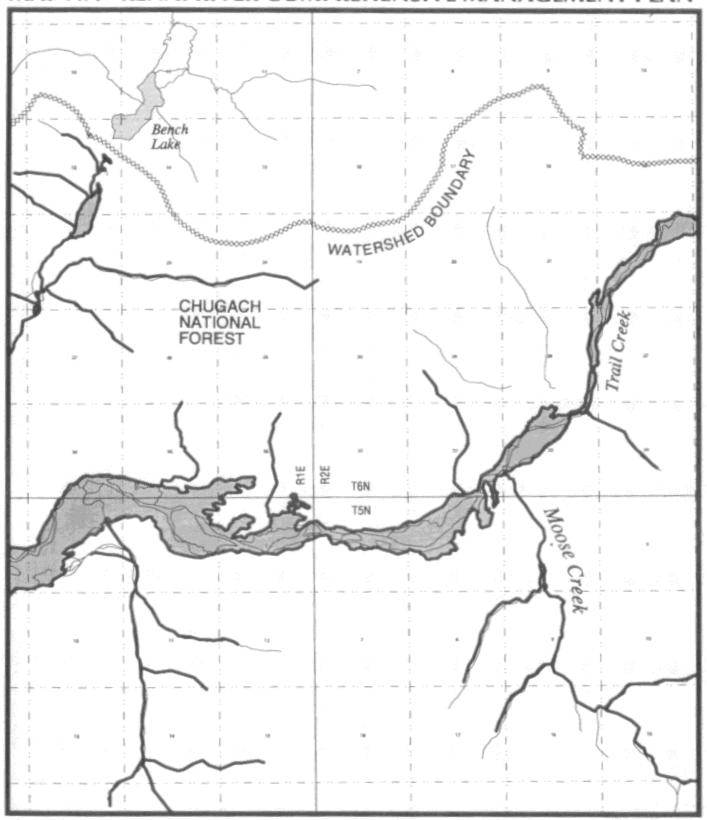







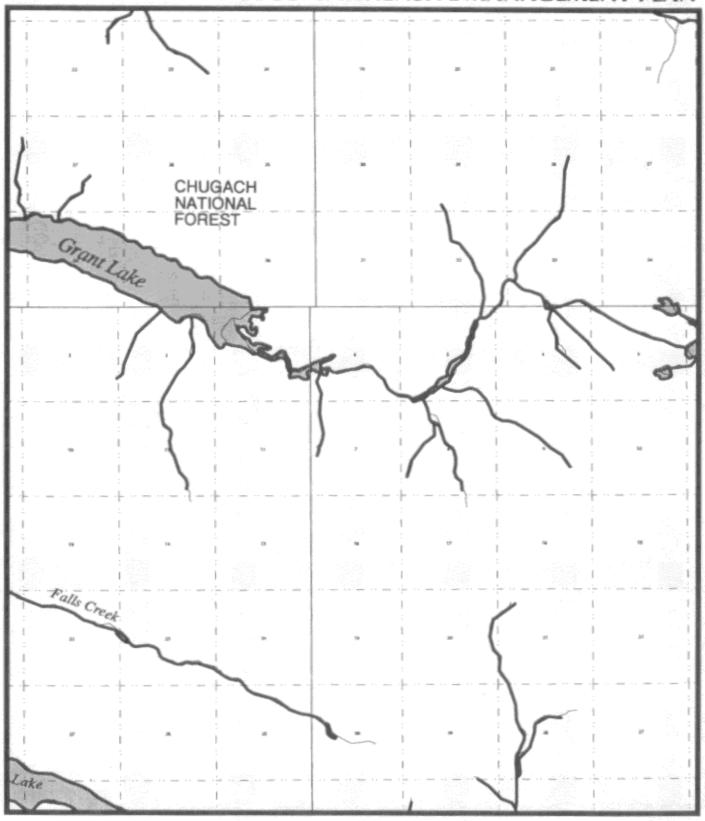
MAP MM - KENAI RIV Lost LakeCHUGACH NATIONAL FOREST November 10, 1998


MAP NN - KENAI RIVER COMPREHENSIVE MANAGEMENT PLAN



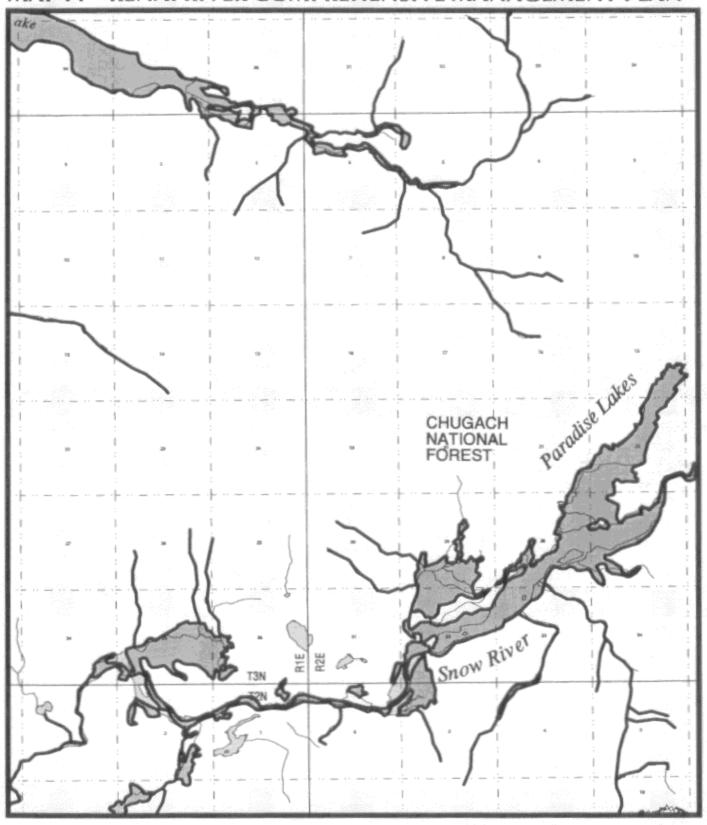



MAP OO - KENAI RIVER COMPREHENSIVE MANAGEMENT PLAN



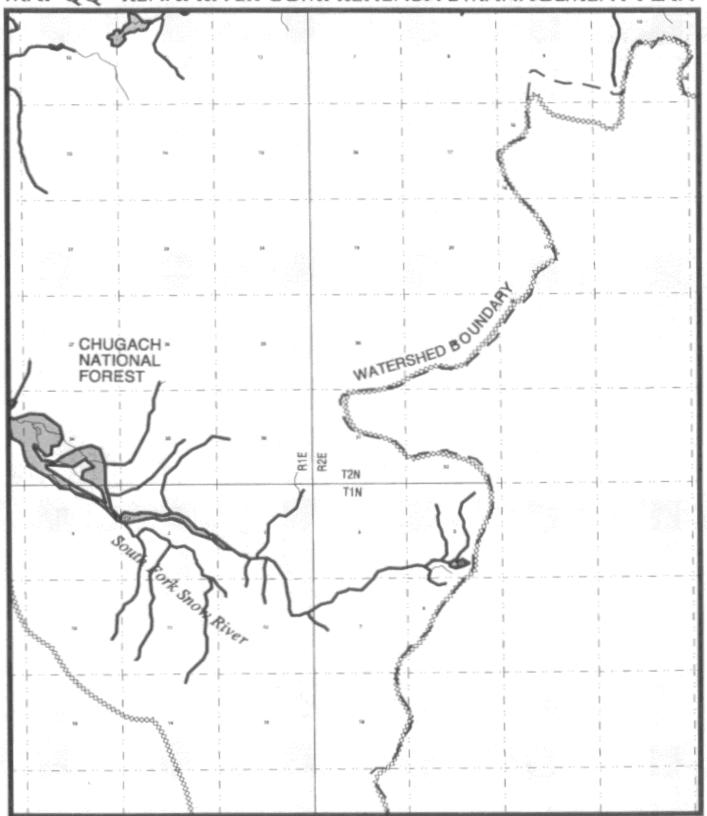



MAP PP - KENAI RIVER COMPREHENSIVE MANAGEMENT PLAN



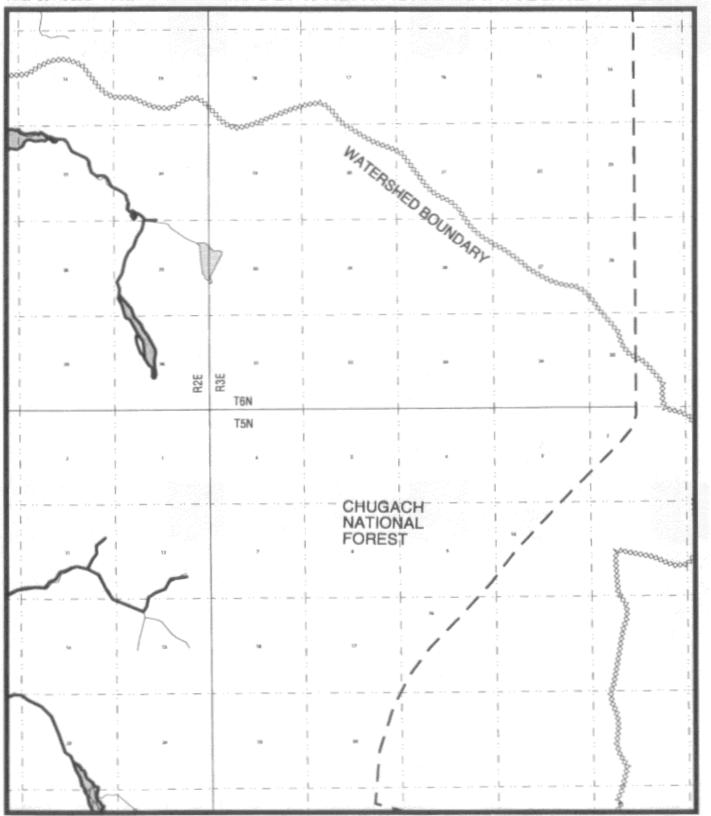



MAP QQ - KENAI RIVER COMPREHENSIVE MANAGEMENT PLAN



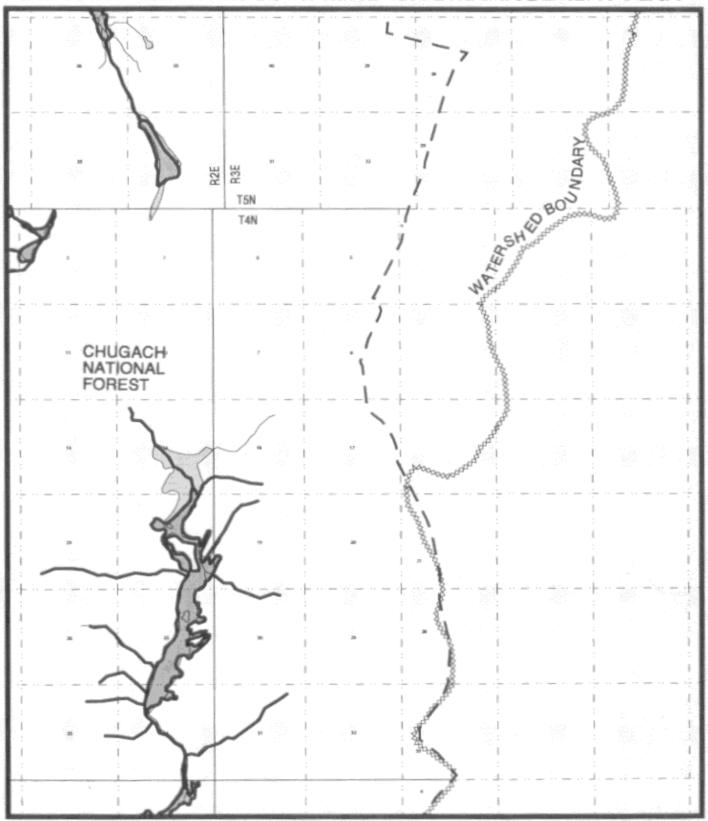


MAP RR - KENAI RIVER COMPREHENSIVE MANAGEMENT PLAN





MAP SS - KENAI RIVER COMPREHENSIVE MANAGEMENT PLAN





MAP TT - KENAI RIVER COMPREHENSIVE MANAGEMENT PLAN

